PERMIAN ROAD SAFETY COALITION NMDOT DISTRICT 2

Carlsbad, May 16th 2023



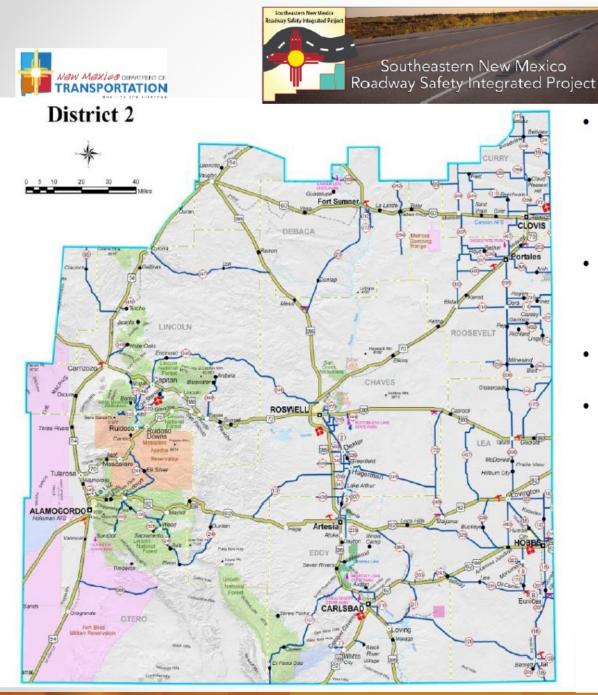
PRESENTER:

MICHAEL SMELKER, PE ASSISTANT DISTRICT ENGINEER



NMDOT

BRIEF BACKGROUND



- District 2: Chaves, Lincoln, Otero, Eddy, Lea, Roosevelt, Curry, De Baca, and parts of Guadalupe and Torrance Counties
- 7750 lane miles of travel, with the most 4 lane non interstate miles in the state.
- 137 communities served
- 16 patrol yards, 2 special crews, 6 project offices

PROJECTS CURRENTLY UNDER CONSTRUCTION US 285

2102164 – US 285 MP 16.39 TO MP 17.76 - \$16 MIL

2102162 - US 285 MP 6.7 - MP 17 - \$ 53 MIL

2102163 – US 285 MP 17.3 TO 21.74 \$29 MIL

PROJECTS CURRENTLY UNDER CONSTRUCTION EDDY COUNTY

US 82 – GREEN STREET BRIDGE

2101881R2 US 82 MP 171 TO MP 172 LOVINGTON – 21 MIL

9900808R2 – US 285 MP 38.5 TO MP 42, INTERSECTION LIGHTING

210467- NM 200 - 62/180 INTERSECTION LIGHTING / SIGNAL

NMDOT

FUTURE PROJECTS

US 285 / NM 31 Intersection FY 23

Estimated Construction Cost: \$22 million

City of Jal Improvements FY 24

Estimated Construction Cost: \$30-\$40 million

NM 31 and NM 128 Site Safety Improvements FY 24/25

Estimated Construction Cost: \$2-\$20 million

NM 128 from NM 31 to the WIPP Road

Estimated Construction Cost: \$50-\$55 million





FUTURE PROJECTS

NM 31 MP 0 TO MP 8:

- ✓ Improvements t NM 31 from 0.5 miles east of U.S. 285 through the NM 128 intersection.
- The NM 31-128 intersection
 - » Estimated Construction Cost: **\$70-\$80 million**



PROPOSED
RURAL
INTERSECTION
ALTERNATIVES

ROUNDABOUT



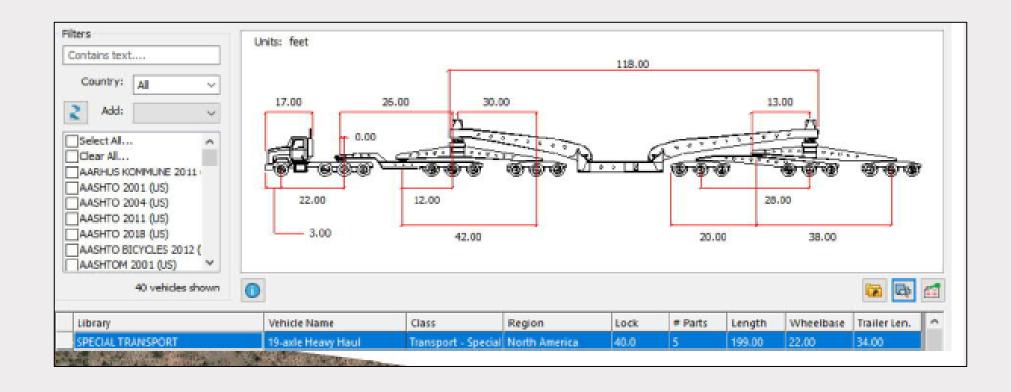
- NM 31 Refinery Road
- NM 31-128

NMDOT

Design Vehicle: 19-Axle – 199' long x 22' wide

NMDOT Permits: 200' long x 22' wide

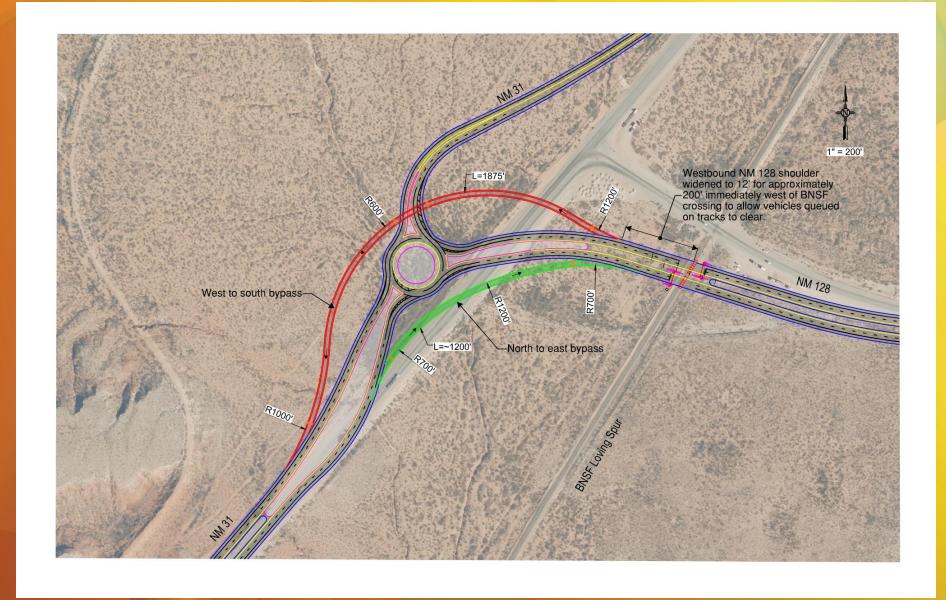
Wind Turbine Blades: 276' long





Proposed Rural Intersection Alternatives

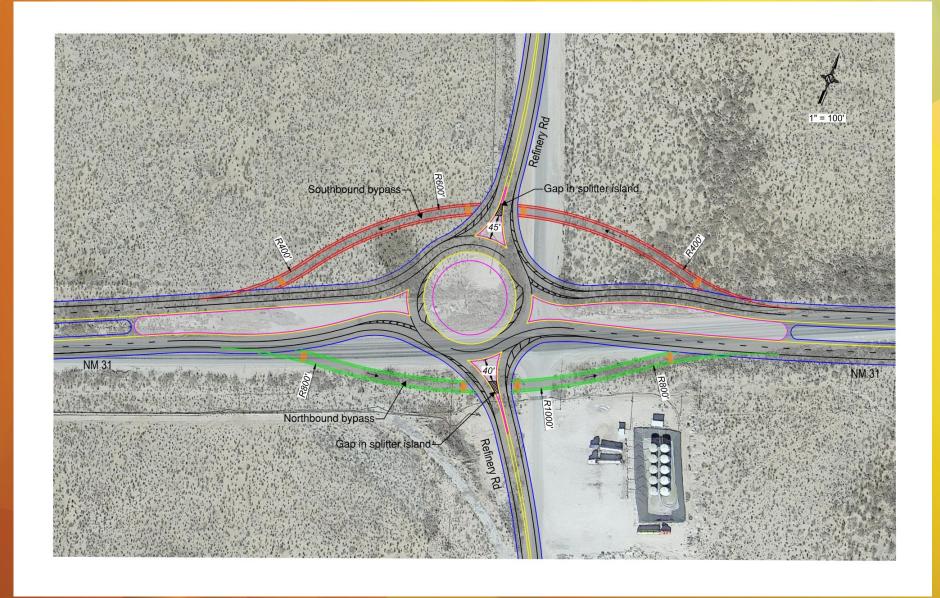
NM 31-128 Roundabout





Proposed Rural Intersection Alternatives

NM 31-Refinery Road Roundabout






Proposed Rural Intersection Alternatives

High T

Intersections

- NM 31 / US 62
- NM 128 / WIPP
- NM 128 Orla
- NM 128 / Buck Jackson



NMDOT

Proposed Rural Intersection Alternatives

Restricted Crossing U-TURN (RCUT)





PROJECTS CURRENTLY DESIGN PHASE

2104730 – US 62 SAFETY IMPROVEMENTS

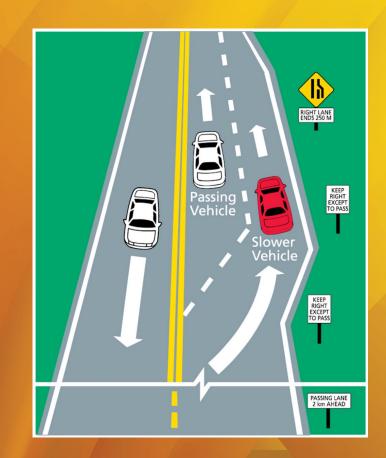
2104740 – US 54 SAFETY IMPROVEMENTS

2100742- US 380 CORRIDOR



ENHANCED
2-LANE
ALTERNATIVES
PASSING
LANES


US 380







GROWTH SOUTH EASTERN NM CARLSBAD – US 62/180 AND US 285





EMERGENCY SAFETY PROJECTS

US 82





Figure 1: Pre-failure screen capture from Google Street View. Dislodged limestone block circled in yellow.





Figure 2: Post-failure photo. Rockfall scarp circled in yellow.





Figure 3: Overview photo of rockfall prior to cleanup of largest blocks.





Figure 4: Leftover rockfall debris on the slope, circled in red. Recommended to clean up by scalers or future storm events could bring this material to the roadway below. Temporary concrete barrier below this area should be considered until scaling can be performed.

NMDOT QUESTIONS

